

# AN INNOVATIVE WEB APPLICATION FOR SATELLITE DATA ORDERING

B.Lakshmi, B.Radhika, T.SaiKalpana, T.JayaSudha, S.Naseepjan, SobinaBhaumik, RichaGoyal, Amit Kumar Singh, D. Smitha, V.VenuGopal, M. ManjuSarma

#### Abstract

With the increase in the options for programmability of the sensors/satellites and the growing archives, increase in the users and their expectations and perception of data selection and ordering, the satellite data ordering systems have become complex. User-friendly interactive web based online services for easy identification of scenes covering user's area of interest followed by an automated dissemination are demands of users. Automation of backend workflows and easy configurability for new sensors and optimum utilization of imaging capabilities of the missions are the requirements of the backend. Instant messaging of order status through email and SMS is the demand of the day. This paper describes the design and implementation aspects of an innovative web application developed using oracle database for data repository and RIA technologies for user friendly and dynamic screens. It provides minimum navigation and ensures session continuity across multiple login sessions.

Keywords: web services, systematic coverage, online dissemination, quick looks

#### Introduction

Various remote sensing satellites are launched with sensors of different characteristics providing data with varying spatial, spectral and temporal resolutions. These satellites are programmed primarily for two types of users. The first category is the data users who request for data from future acquisitions for the specific area by the selected satellite and sensor combinations. The other category is the registered ground stations who request the data downlinks for their station based on their visibility and imaging options enabled to them. The requests from the first category of users result in acquisition of data as per the specific inputs and supply of products or supply of products selected from archives. This data gets scheduled for downlink at NRSC/ISRO owned ground stations either by direct real-time downlinks or by playback downlinks through onboard recording. The second category of user requests result in real-time downlink to the ground station. The data downlinked at NRSC/ISRO ground stations is processed to generate quick looks catalogs and products which are sent to this application for archival. The quick looks and products (off-the-shelf products) catalogs are organized in a suitable format for efficient browsing and ordering. Services are provided to select the satellite data coverage for the area of interest, either from archives or through collections or through a combination, and subsequent online product dissemination. All the supply is based on advance paid by the user. This paper described the design, development and deployment of the web application which is called as the User Order Processing system.

Key features of the application are

- Easy access and navigation
- Customized services based on the user profile
- Selection procedure varying from simple to exhaustive
- Map based frontend for easy visualization of selected area and scene footprints
- Multiple options for marking area of interest
- Provision to select multiple sensors to complete the AOI coverage
- Identifying the AOI gaps while selection through archives and automating the collection requests by user choice
- Drop down menus to eliminate entry errors
- Segmenting provision to handle large AOI
- Provision to visualize the AOI coverage while selection and dissemination
- Generic design to enable easy addition of new sensors and products

The system is designed to handle two categories of functions. These are segregated based on the accessibility requirement. The first category of function is meant for the users/ground stations for placing data/downlink requests and is accessible through internet. The second category of functions is provided for internal use to carry out management functions and background processes which automate the workflow and event based messaging.

The internet accessible functions are

- Online registration
- User authentication
- Data selection and data collection
- Status monitoring



- Demos for system familiarization
- Help for guidance

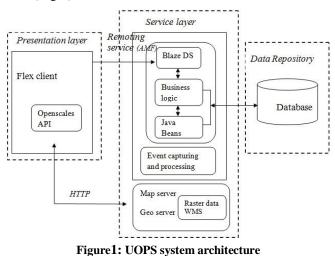
The internal functions include

- Accounting
- Invoice generation
- Functional hierarchy creation
- File maintenance
- Quick look and product Archival
- Failure indications
- Mail and SMS intimation
- Ftp posting of data
- Work flow automation

### Architecture

User order processing system is designed based on hybrid component based layered architecture. The component based architecture focuses on decomposition of design into logical components that bring forth well-defined interfaces containing methods, events and properties. It manages mechanics of locating components and their interfaces, passing messages between components and maintaining state. The layered architecture focuses on grouping related functionality within the application into distinct layers stacked vertically and strong separation of concerns that enables flexibility and maintainability.

As it supports various user profiles and implements configurable business rules, the application is complex and the high level design requires layer segregation. Functional requirements are decomposed to create loosely coupled, context independent and extensible components. The interactions between these individual layers take place using asynchronous procedure calls. The system architecture is depicted in [Fig 1].



# [3], an open source mapping framework based on Action Script and Flex.

#### b. Service Layer

a. Presentation Layer

The service layer is embedded with business logic, map server and the event processor.

It facilitates the user to interact with the system for

browsing/ordering and arrive at the selection followed by

visualization results. The presentation layer is designed to

capture the user inputs which are customized based on the

user profile and the outcome of the search resulted after ap-

plying the business rules. The interactive and monitoring

services are rendered through a rich graphical user interface.

Visualization features for archived image/scene footprint

display on satellite map are designed using OpenScales API

Business logic consists of functional building blocks for processing the inputs captured by the presentation layer. The inputs received are channelized to various workflows with varying granularity, comprising of processing modules and Data Access Objects that manipulate the repository. The results are subsequently formatted as frames and made available to the presentation layer.

The map server [4] is responsible for rendering map visualization to the presentation layer. It provides display of user's area of interest and selected scene footprints.

The event processor captures an event, performs eventcentric actions and subsequently notifies its occurrence.

#### c. Repository

The repository [Fig 2] contains heterogeneous information comprising of quick look and product metadata, user profiles, orders and data collection requests and the details of registered ground stations. The quick look and product metadata is organized using spatial feature to enable search with geometrical shapes. The user profiles contain information about the registered users for the services. The order and data collection requests database has information about the archived and demand based collections ordered along with products supplied and invoices generated.

AN INNOVATIVE WEB APPLICATION FOR SATELLITE DATA ORDERING



ISSN:2319-7900

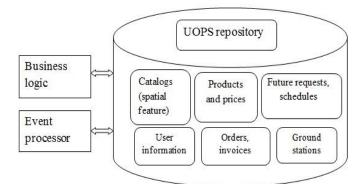


Figure 2: UOPS Repository

### Design

#### a. Presentation Layer

The presentation layer is designed to provide user interface forordering from fresh collection and archived catalogs, status monitoring, related ancillary services, administrative and control functions.

The thrust while designing presentation was user friendliness, appealing GUI, easy navigation and built-in validations, enumerated context sensitive pull down options and flexibility for re-configuring. Custom built components are designed for dynamic tab creation for capturing satellitesensor specific user inputs, filtering information on data grid, rendering hierarchical information and interactive drill down menus for macro to micro level detail [1][2]. Pluggable components are created for modularity and reuse. UI components are exploited to build customized column renderers for a single data grid. Validation of user inputs is done through selective entry and format and boundary checks. The application view is segregated and customized based on user profiles.

The GUI layout is managed to present blocks of information progressively within a single page minimizing navigation.XML is used for configuration files for flexibility, extensibility and interoperability. To enable persistence of the incomplete user session,XML based storage and retrieval for context datais designed. Visualization of selection is enriched by providing display of user's area of interest overlaid by annotated scene footprints.Status based scene foot print color coding is provided as a part of status monitoring service. The visualization services are made informative by adding administrative boundaries as layers with panning and zooming feature with a satellite map as background

#### b. Service Layer

The service layer incorporates various components like the business logic, map server [4] and event processor. The business logic deals with real-world business rules and defines interactions between business objects. It executes the workflows defined to process inputs captured and queries identified at presentation layer and sends results back to presentation layer.

The three layer architecture is implemented using MVC design pattern. Model-view-controllerisolates business logic representing workflows and rules for data manipulation from user interface and controller to manage communication between the business logic and user interface by listening to events and routing them to the appropriate adapter and subsequently sends corresponding results back to the user interface for visualization. UOPS being a data and operations intensive application requires many transactions to be performed. As establishing a database connection for each transaction is costly, the Object Pool design is chosen to create and re-use a set of database connections. Also, to maintain a single activity log of the application usage and the workflows executed for monitoring and debugging, the Singleton pattern is chosen and implemented. Session termination after 60 idle minutes is implemented to prevent idling of resources.

XML is used to create standard interface file formats, customized satellite sensor specific tags, defining set of rules for validation, and interpretation of various satellite sensor characteristics. This enables future extensibility, interoperability, facilitating the comparison and aggregation of data and provision to embed multiple data types in future. The application uses Adobe BlazeDS, an open source server based Java remoting and web messaging technology. It facilitates effective integration of flex and Java by enabling remote procedure calls and message exchange between different platforms. Exchange of data between service layer and presentation layer is through remote objects. The serialized data is handled by POJOs at service layer and data binders at presentation layer.

The entire workflow right from future acquisition request posting, catalog building to work order generation that drives production chain is managed by status change events. The status events from the scheduling system and product generation system are also received, consumed to notify the status through SMS, emails and notifications on presentation layer.

Ancillary functions and services are designed for the user management on Intranet which includes monitoring of user requests, manage internal functional hierarchy and information such as product specification, price, and perform invoice and account operations.

#### c. Repository

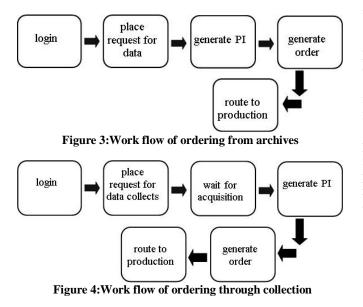
Large volumes of satellite data catalogs are archived over years since the first satellite (IRS 1A) launch in 1988. The

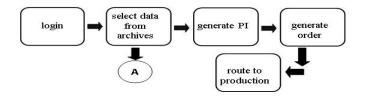


repository is designed considering the data to be stored, transactions to be performed and their frequency. The data is organized into relations and its integrity and dependency is defined using primary key and reference constraints. Normalization up to the 3rd level is applied to remove redundancy and ensure data consistency. Spatial database is exploited to store and retrieve geographical information for archival and querying process to improve performance. The extents of the scenes are stored as SDO\_GEOMETRY data type, spatial index is created and spatial operator SDO\_RELATE is used for fetching the data. Join queries are also used to fetch data across tables for statistical information and status reports.

#### d. Work Flow

There are three types of basic work flows. The first one is ordering from archives [Fig 3]. Here the scenes are ordered either by selecting through quicklook/product catalogs or both. The second workflow is ordering for data collection [Fig 4] and the third workflow handles the orders which are combination of archived scenes and collection [Fig 5]. For future collects the user specified area is programmed for acquisition, scheduled for downlink and after receiving the quick looks, the orders are routed for product generation.





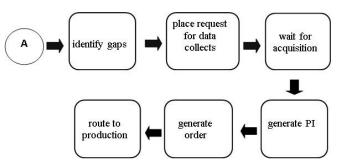


Figure 5:Work flow of ordering through archives & collection

The workflow from data selection to product dissemination is automated to optimize the turnaround time of product delivery. Re-entry points have been defined at relevant stages of the workflow for easy resumption of the session as shown in Fig 3. The data selection process can span across multiple sessions. The previous selection can be saved by adding selected scenes to cart / performa invoice. The inputs saved can be routed as a single order when it is not pertaining to different AOI. During the course of multiple sessions, the working context can be restored.

#### e. Security

As the application is exposed to public network, the vulnerability of being attacked or security being breached becomes all the more pervasive. The Flash player executing this application runs inside a security sandbox [5] preventing the client from being attacked by malicious application code and allows only domain specific resource access i.e. a swf file from a specific Internet domain can always access all data from that domain. The security sandbox puts application's assets in the same security grouping. Flexapplications also provides protections for client computer's disk data and memory usage through memory and processor safeguards preventing application from taking control of excess system resources for indefinite period of time. Other aspects of security are handled through the following measures

- Proper authentication and authorization are achieved through password protected login mechanism and email verification so that only valid users are allowed to access the application.
- To ensure that the application is not vulnerable to cross-site scripting and SQL injection, input validations are done and drop-down menus are provided wherever relevant to prevent user from injecting any malicious code.
- Captcha is implemented to ensure that only a human interaction is creating an event in the application.
- The application server and database server has been put on separate network to provide extra layer of security



and preventing the database server security from being compromised.

### Implementation

Front end components are designed using MXML and Action Script provided by Adobe Flex. Adobe Flex, used for front-end design for this application, is based on RIA (Rich Internet Application) technology that resides on client, provides rich media, asynchronous communication, data persistence and reduced network consumption. Flex applications offload computation from server to the client minimizing network traffic and latency in fetching response for interactive user interfaces. It comprises of MXML, a markup language based on Extensible Markup Language for layout creation and ActionScript for user interaction, complex data functionality, and any custom functionality not included in the Flex class library.Adobe BlazeDSis used for communication between front end and the back end business logic using the remoting services. OpenScales, chosen for building map based front end, is an Open Source mapping framework based on ActionScript 3 and Flex. It support different kind of layers and is OGC complaint, having drawing and fast vector rendering capabilities. The business logic is implemented in JAVA and open source libraries like JAXB, Geo Tools and Java Topology Suite are used. The data access objects are implemented as POJOs for transactions with the repository. The database is implemented in Oracle 10g. Spatial feature of Oracle is used to store and retrieve geographical information using spatial queries. GeoServer [4] which is a java based, platform independent server is used as a map renderer, in which the word image and the administrative boundaries are published. OpenScales API is used to fetch the data from Geo Server using WMS/WFS protocol. Four sample screen shots [Fig 6, 7, 8, 9] of the application are shown below.

	Logn	Services	Home FAGs Derror Terms and Configuration Recommended Configuration
	Login	Data Selection and Ordering	Flash Player 9 (9.0.31) or higher Download Flash Player
Usemane: +		Quick Ordering	Screen resolution 1024"768 or 1152"864, if smaller, use FullScreen
Password +		Deta Downinik Oxfor Maters	Browsers supported Details
inter o Sers	Colder and the second	-Future collects - ResourceSat.2 and RISAT.1 are only supported in this version	Google Chrome 30.0 or above
	Date Availability	There cone to a restarce sally and in sall i are only supported in this reliant	ISS Satellite Date
tellte	CatalyaliableForm	STREET, STREET, ST. BURNING, St. Burning, Street, St.	INS Selected Data
	01-341-2012		The second s
cource/Sat-2	08-May-2011	A CONTRACTOR OF	and the second s
artoSat-29	13-Jul-2010		and the second sec
santial-2	01-Jan-2010	Contraction of the second	
artoSat-2	14-Apr-2007		
artoBat-1	08-May-2005	Narrow Constant 1979 State Est	
recurceSal-1	07-Dec 2003	A AND	
ceanSal-1	01-Jul-1909		
(s-10)	01-Jan-1990		
S-10	14-Nov-1995 to 20-Sep-2007	Contract of the second se	
15-18	02-Oct-1991 to 09-8ep-2001		
9-1A	04-Apr-1999 to 29-58ay-1991		
H19	21-Apr-2010		
V118	21-Sep-2005	A A A A A A A A A A A A A A A A A A A	
4457	04-Apr-2004		
AUK	31-Dec-2003		and the second s
ERRA	01-0d-2002		And Denter the State

Figure 6:UOPS front page



Figure7:Data selection and ordering



Figure 8:Request for future collects



Figure9:Order status monitoring

# Deployment

The application is deployed on two Linux based 2 CPU Blade Servers. The Deployment is shown in [Fig 10]. In order to manage the ever increasing load on application, both the servers are connected to load balancer. As the application is exposed to the public network, all the servers are within the organization firewall. The map server is deployed



on windows server and FTP server is used for product dissemination. This application is accessible in <u>www.nrsc.gov.in</u> as a link 'Order Satellite Data'.

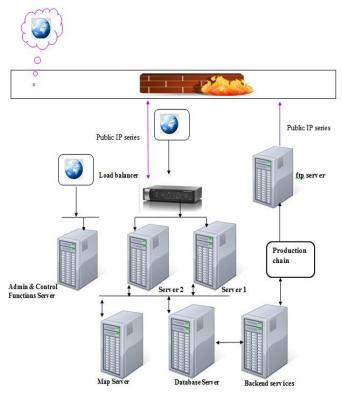


Figure10: Deployment Diagram

### Testing

The main aim of testing a web application is to verify the conformance of the application for the specified functional interface, performance and security requirements. As the application is vast with integrated functionalities, a separate test team and quality assurance (QA) team has been involved in carrying out the testing. Both Manual and automated testing procedures are followed to validate the functional and nonfunctional requirements of the web application.

The testing procedure was initiated early in the software development life cycle to systematically carryout unit, integration and system testing [6]. The user interface is thoroughly evaluated to uncover the errors pertaining to navigation, aesthetics, syntax and semantics. Compatibility of the application with several browsers, operating systems and screen resolutions is manually verified.

Rational Functional Tester (RFT) tool is used to perform functional and regression testing, Rational Performance Tester (RPT) tool has been used to check the performance by increasing the load on the server up to 50 concurrent users.

The application is tested to ensure the security of data and resources from unauthorized access.

# Conclusion and Future work

The application is realized with less navigation, rich GUI and faster response. The future plan is to extend this application to mobile devices. Knowledge based guided search for easier and user friendly navigation is also planned based on user's previous requests and queries for the selected application area.

### Acknowledgments

The authors would like to thank Director, NRSC for giving us the opportunity to realize the product. The authors would like to acknowledge each and every individual in data processing area, NRSC Data Centre, Quality Assurance group and the internal users of the application for their critical review to improve the product to meet the purpose for which it was envisaged.

### References

- [1] Using ADOBE® FLEX® 4.6
- [2] blog.flexexamples.com
- [3] www.webmapsolutions.com/openscales-arcgis-flexapi
- [4] www.geoserver.org
- [5] SreenivasaRaoBasavala, Dr.Narendra Kumar, Dr.AlokAgarrwal Article: Finding Vulnerabilities in Rich Internet Applications (Flex/AS3) Using Static Techniques, I.J.Modern Education and Computer Science, 2012, 1, 33-39 Published Online February 2012 in MECS
- [6] Ron Patton (PEARSON Education), Article: Software Testing